

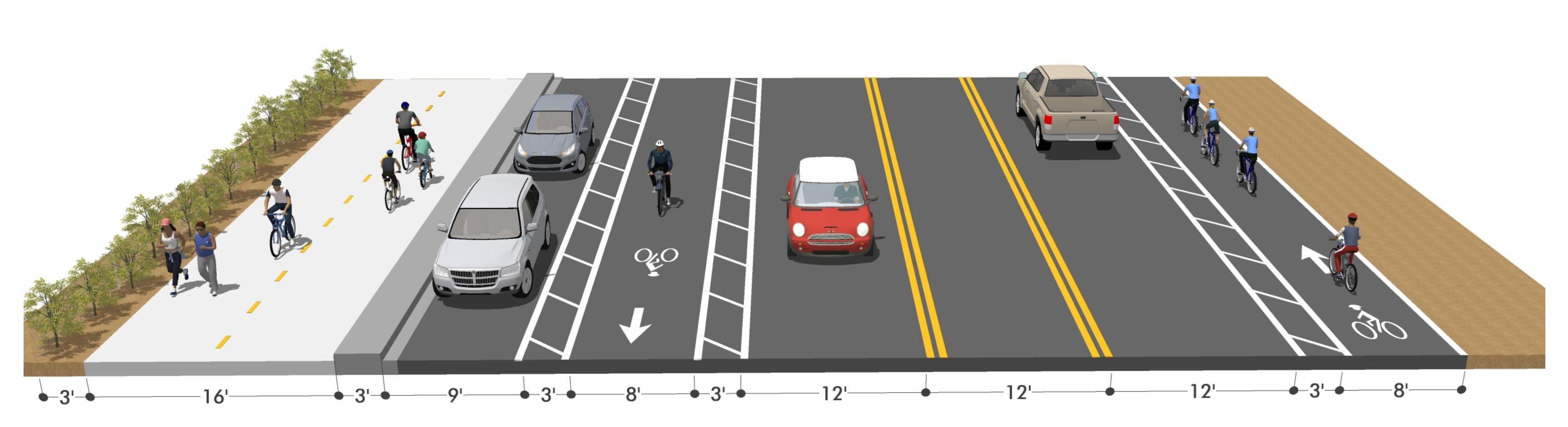


COASTAL RAIL TRAIL ENCINITAS - CHESTERFIELD DRIVE TO E STREET

### SAN ELIJO AVENUE BETWEEN VERDI AVENUE AND CORNISH DRIVE

**TransNet** SANDAG

## **EXAMPLE SECTION**





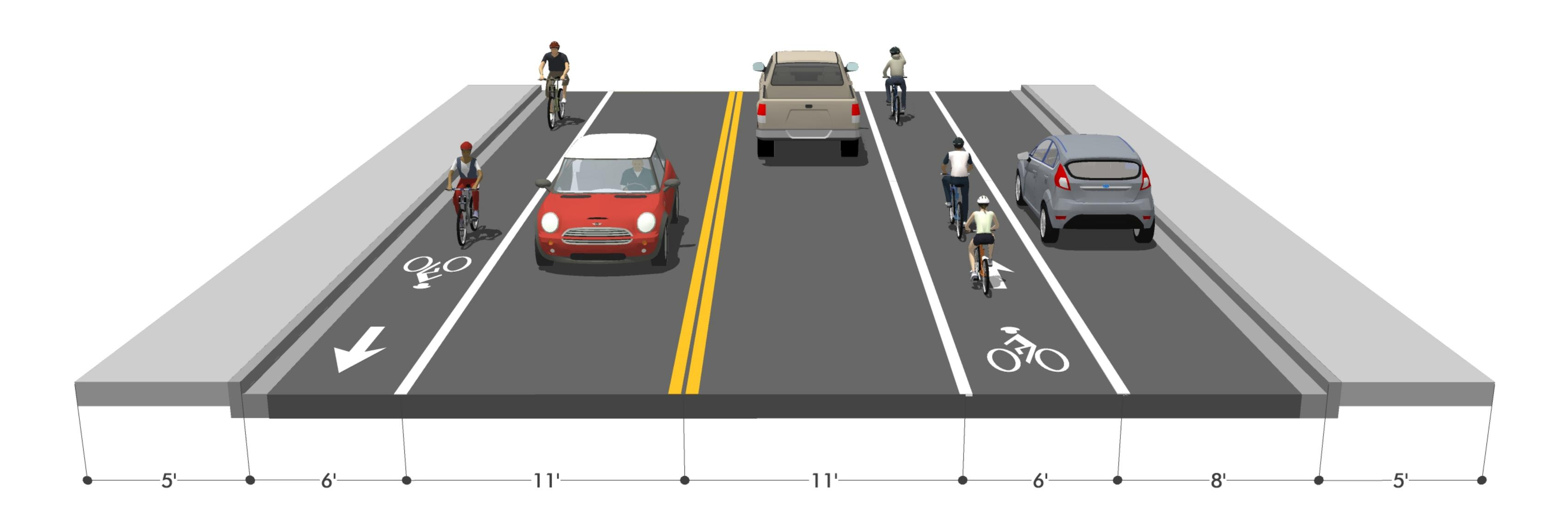
COASTAL RAIL TRAIL ENCINITAS - CHESTERFIELD DRIVE TO E STREET

### COAST HIGHWAY 101 NEAR SAN ELIJO STATE BEACH PARKING LOT

**TransNet** 

## **EXAMPLE SECTION**





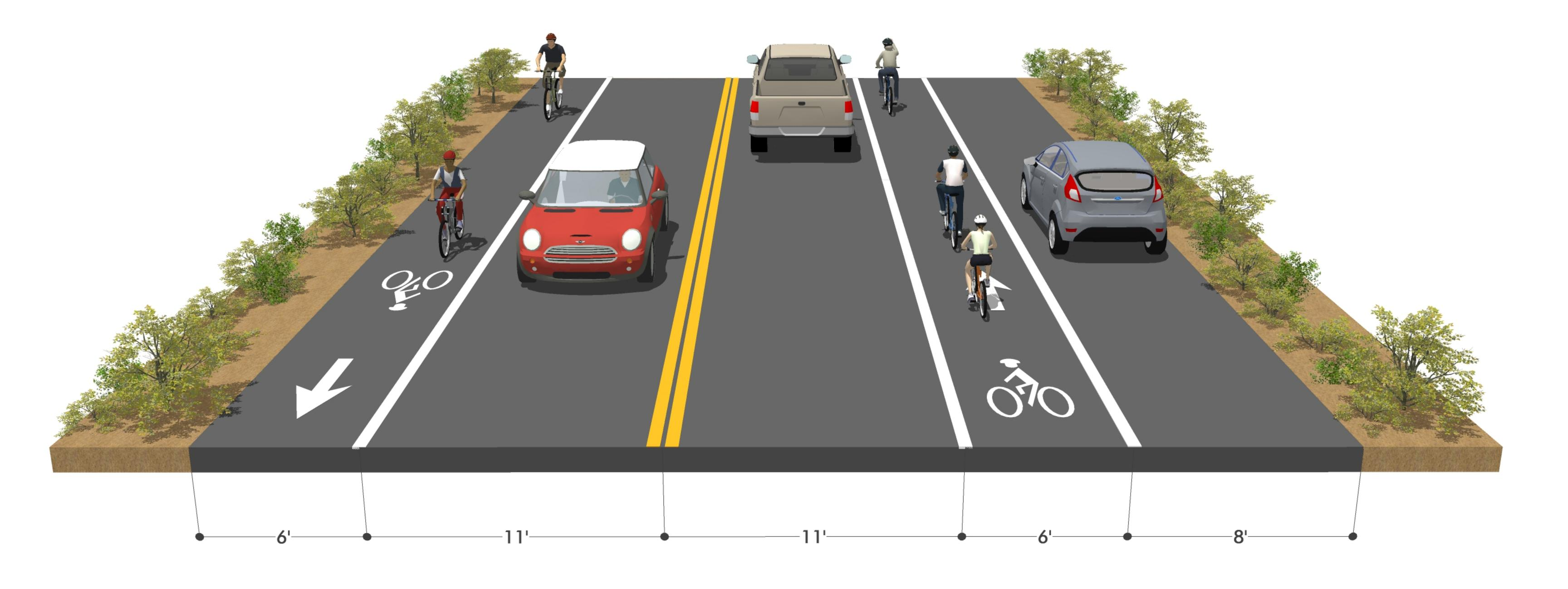


COASTAL RAIL TRAIL ENCINITAS - CHESTERFIELD DRIVE TO E STREET





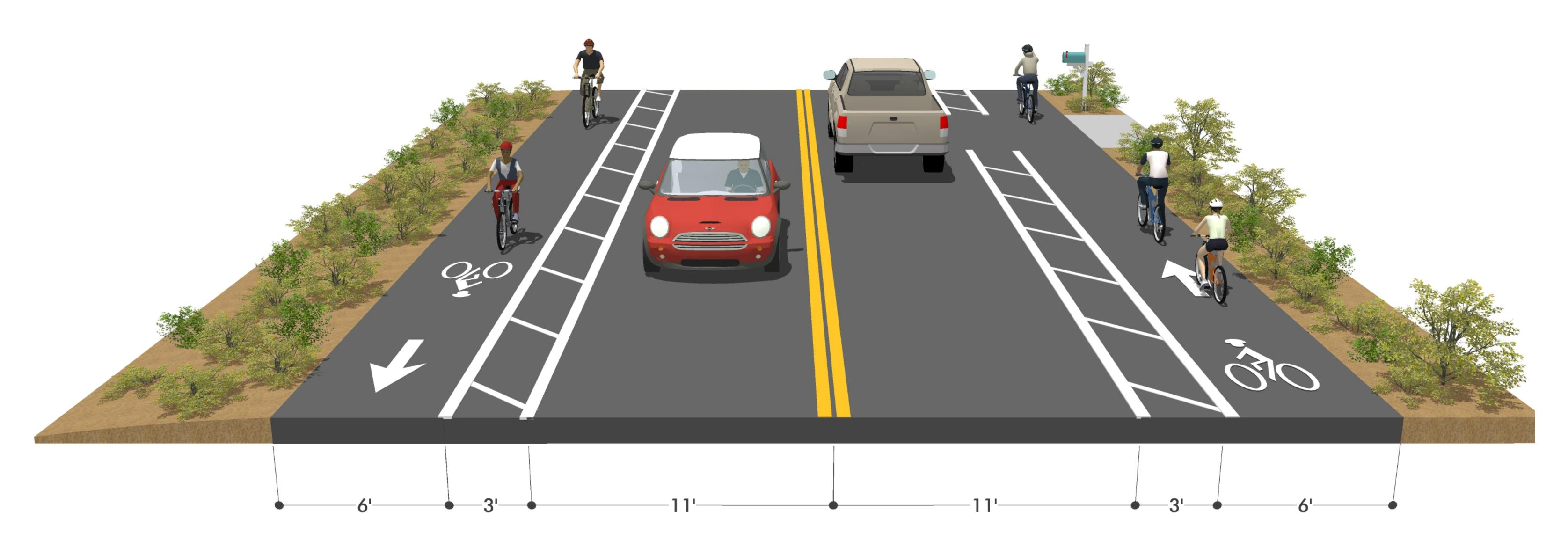
# **EXAMPLE SECTION VULCAN AVENUE NORTH OF F STREET**





COASTAL RAIL TRAIL ENCINITAS - CHESTERFIELD DRIVE TO E STREET

# **EXAMPLE SECTION VULCAN AVENUE SOUTH OF F STREET**





COASTAL RAIL TRAIL ENCINITAS - CHESTERFIELD DRIVE TO E STREET

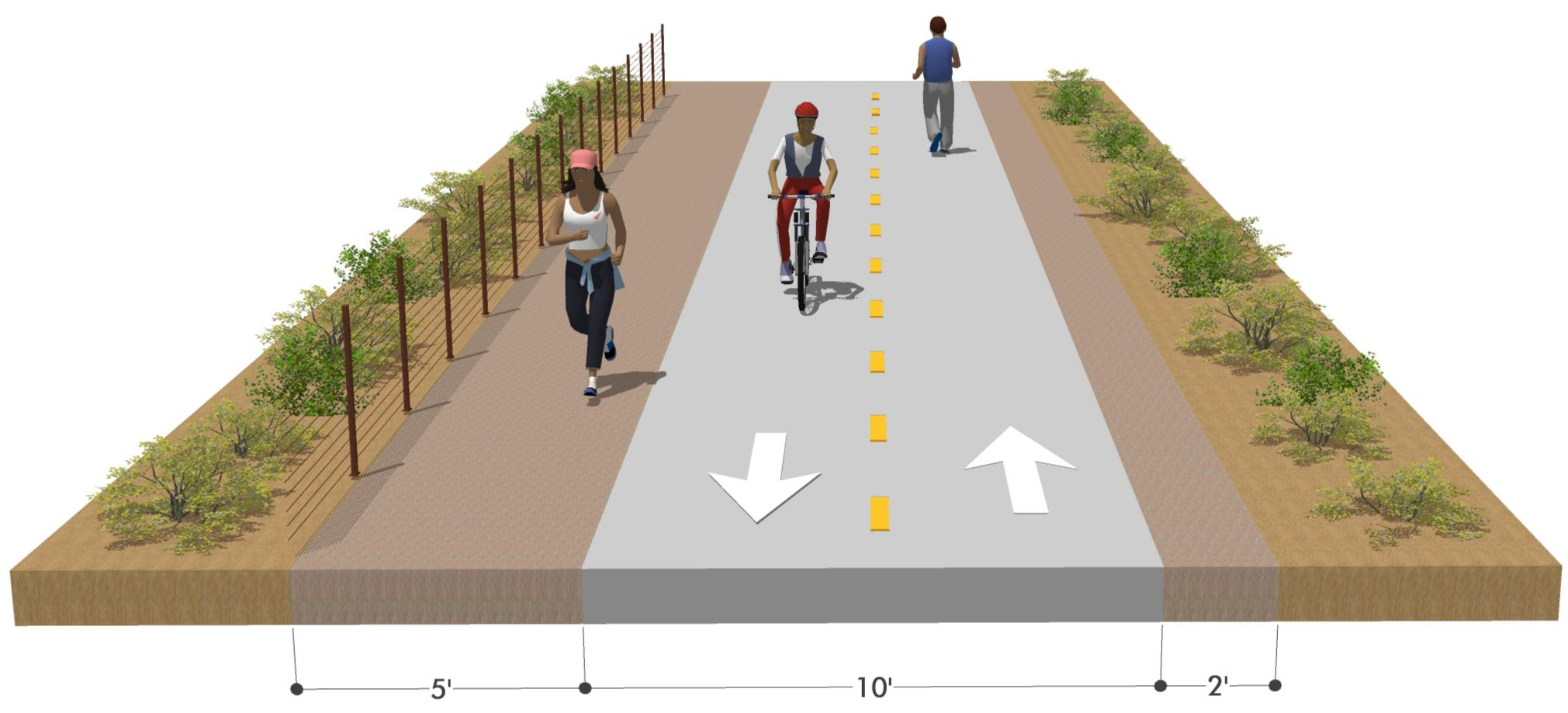
SANDAG

**TransNet** 

## EXAMPLE SECTION VULCAN AVENUE NEAR I STREET









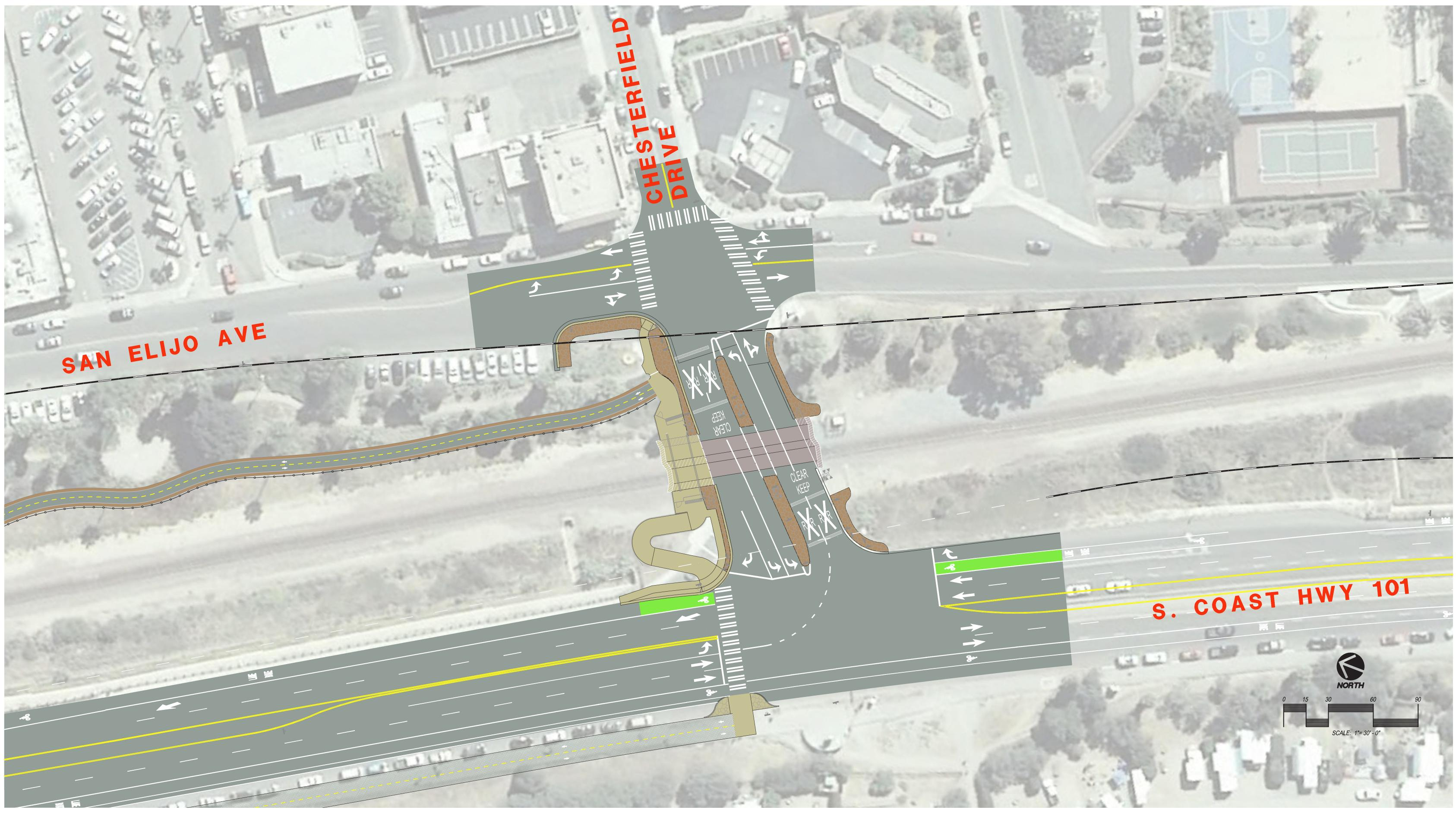
COASTAL RAIL TRAIL ENCINITAS - CHESTERFIELD DRIVE TO E STREET

SANDAG

**TransNet** 

# EXAMPLE SECTION SHARED-USE PATH NEAR MONTGOMERY AVENUE

KeepSanDiegoMoving.com/EncinitasBike





COASTAL RAIL TRAIL ENCINITAS - CHESTERFIELD DRIVE TO E STREET

### SAN ELIJO AVENUE/CHESTERFIELD DRIVE/S. COAST HIGHWAY 101 INTERSECTION



## **PLAN VIEW**