

# NORTH PARK | MID-CITY BIKEWAYS

**UNIVERSITY BIKEWAY** 

**OCTOBER 17, 2017** 



- I. Project Process / Timeline
- II. Project Overview
- III. Concept Plans
- IV. Next Steps

#### **SANDAG Project Manager**

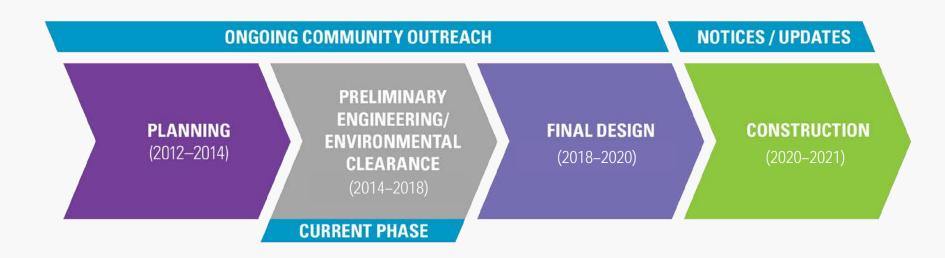
Alison Moss
University Bikeway
(619) 595-5354
alison.moss@sandag.org





# NORTH PARK | MID-CITY BIKEWAYS

#### **SCHEDULE: UNIVERSITY BIKEWAY**

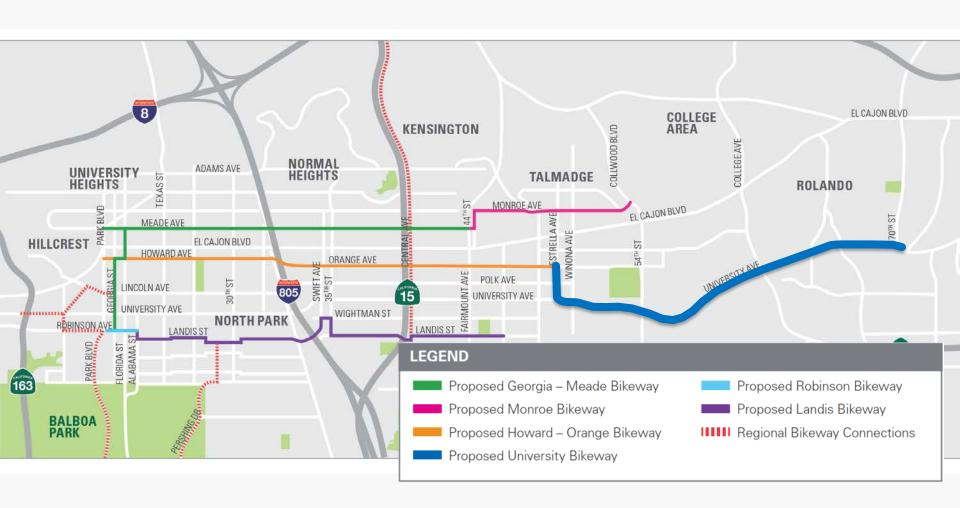








# NORTH PARK | MID-CITY BIKEWAYS









#### **BICYCLE MASTER PLAN – CITY OF SD**







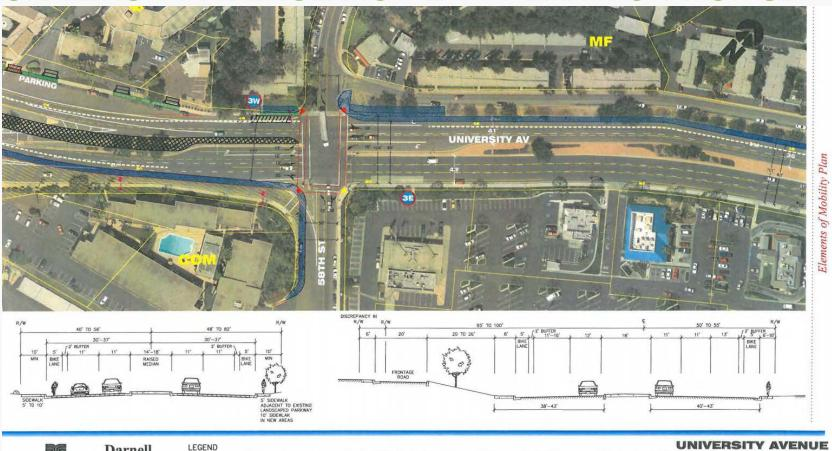




EXIST. ADA COMPLIANT

PROPOSED CURB RAMP

#### **NIVERSITY AVENUE MOBILITY PLAN – CITY OF SD**



REPLACE SIDEWALK - 10' WIDE

PROPOSED BUS PAD

REPLACE/ADD SIDEWALK - 5' WIDE XXXXXXXX PROPOSED RAISED MEDIAN





Darnell

& ASSOCIATES, INC.

TRANSPORTATION PLANNING

**MOBILITY PLAN** 

**OPTION 1** 



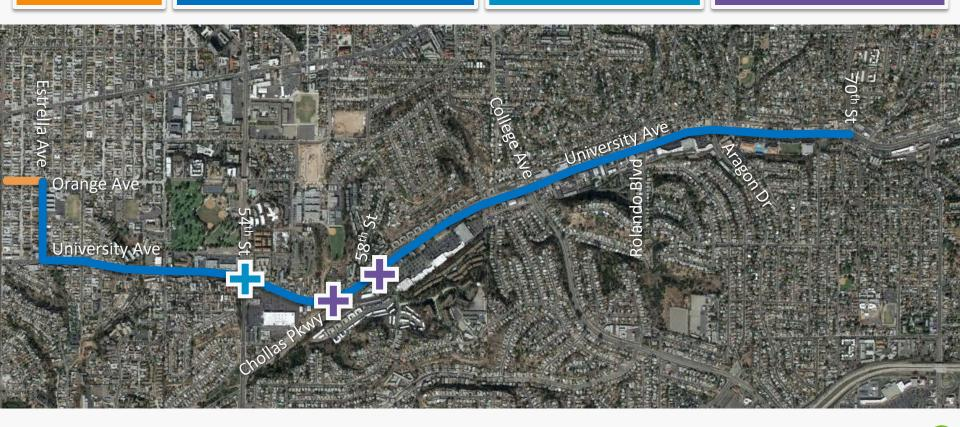
#### **PROPOSED IMPROVEMENTS**

Bike Boulevard

Buffered & Protected Bike Lanes

Protected Intersection

Reconfigure Intersection









#### **PROPOSED IMPROVEMENTS:**

Parking Protected Bike Lanes



#### **PARK**

Park away from the curb, outside the bikeway and to the left of the buffer zone.

#### LOAD

Use the buffer zone to access your car. Watch for passing bikes.

#### BIKE

Ride in the new protected bikeway. Watch for crossing pedestrians.

#### WALK

Use the pedestrian path to get to your destination or to the crosswalk.



#### **PROPOSED IMPROVEMENTS:**

Parking Protected Bike Lanes








#### **PROPOSED IMPROVEMENTS**

Protected Intersection





#### **PROPOSED IMPROVEMENTS**

Protected Intersection





# UNIVERSITY BIKEWAY CITY HEIGHTS

TERALTA EAST
FAIRMOUNT VILLAGE
COLINA PARK
CHOLLAS CREEK



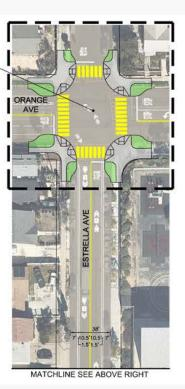




#### **ESTRELLA AVE, FROM ORANGE AVE TO UNIVERSITY AVE**

- "Bike Boulevard"
- Pedestrian enhancements

IMPROVEMENTS TO BE COMPLETED AS PART OF HOWARD-ORANGE BIKEWAY PROJECT



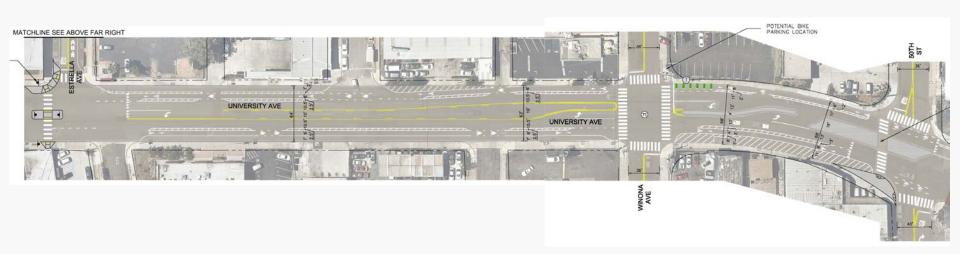








#### UNIVERSITY AVE, FROM ESTRELLA AVE TO 50<sup>TH</sup> ST




- Median refuge
- Pedestrian-actuated flashing beacons
- Buffered bike lanes





#### UNIVERSITY AVE, FROM 50<sup>TH</sup> ST TO 52<sup>ND</sup> ST



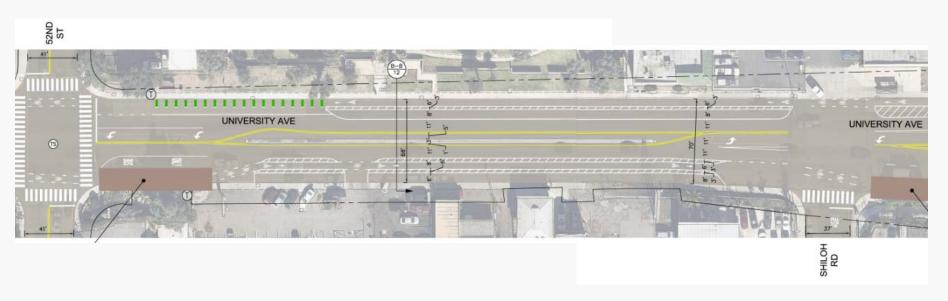
Parking protected bike lane (S)







#### UNIVERSITY AVE, FROM 52ND ST TO SHILOH RD



- Parking protected bike lane (N)
- Buffered bike lane (S)





## UNIVERSITY AVE, FROM SHILOH RD TO 54<sup>TH</sup> ST









#### **UNIVERSITY AVE & 54<sup>TH</sup> ST**







# UNIVERSITY BIKEWAY EASTERN COMMUNITIES

EL CERRITO HEIGHTS
ROLANDO
ROLANDO PARK
REDWOOD VILLAGE
OAK PARK
WEBSTER








## UNIVERSITY AVE, BETWEEN 54<sup>TH</sup> ST TO 58<sup>TH</sup> ST



Median refuge







#### **UNIVERSITY AVE & 58<sup>TH</sup> ST**

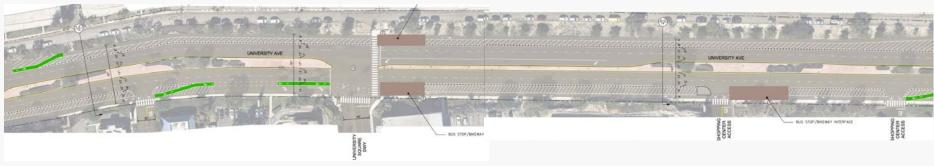






## UNIVERSITY AVE, FROM 58<sup>TH</sup> ST TO COLLEGE AVE

- Protected bike lanes
- Conflict markings at dedicated right turn lanes









# UNIVERSITY AVE, FROM COLLEGE AVE TO ROLANDO BLVD

- Buffered bike lanes
- Conflict markings at dedicated right turn lanes

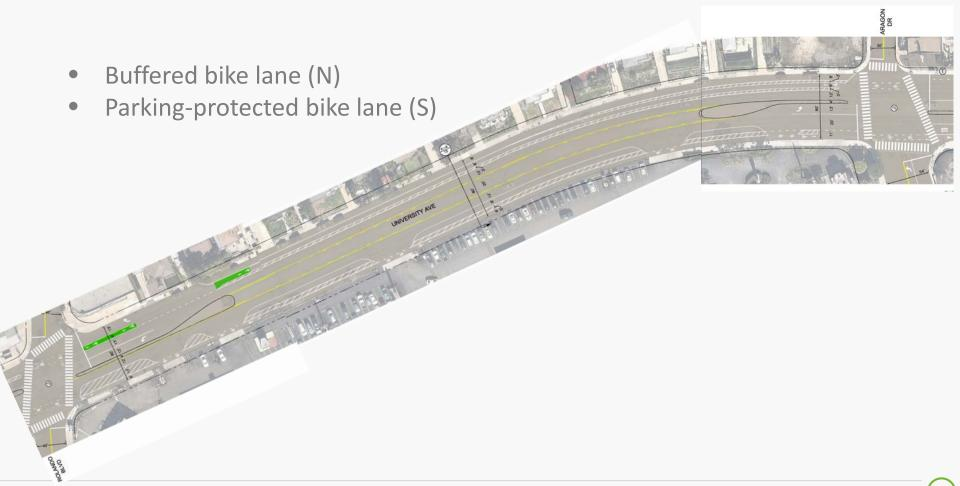









#### UNIVERSITY AVE, FROM ROLANDO BLVD TO ARAGON DR







#### UNIVERSITY AVE, FROM ARAGON DR TO 68<sup>TH</sup> ST





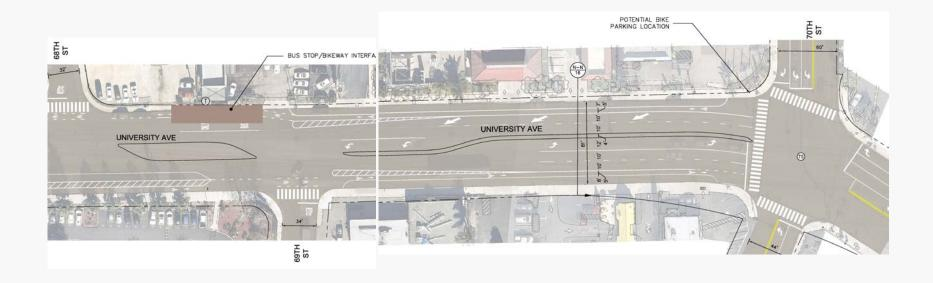
- Parking-protected bike lanes
- Conflict markings at intersections and driveways





# UNIVERSITY AVE, FROM 68<sup>TH</sup> ST TO 70<sup>TH</sup> ST

- Buffered bike lanes
- Standard bike lanes







#### **FUTURE OPPORTUNITIES FOR INPUT**

- I. Public Meeting (Late 2017 Early 2018)
- II. Revisit community groups, including Rolando Community Council (Spring 2018)
- III. Open House / Public Hearing (Late Spring 2018)



# **QUESTIONS?**

Alison Moss
Project Manager
San Diego Association of Governments
(619) 595-5354 / Alison.Moss@sandag.org

KeepSanDiegoMoving.com/UniversityBikeway

