

NORTH PARK | MID-CITY BIKEWAYS

UNIVERSITY BIKEWAY

OCTOBER 10, 2017







- I. Project Process / Timeline
- II. Project Overview
- III. Concept Plans
- IV. Next Steps

SANDAG Project Manager

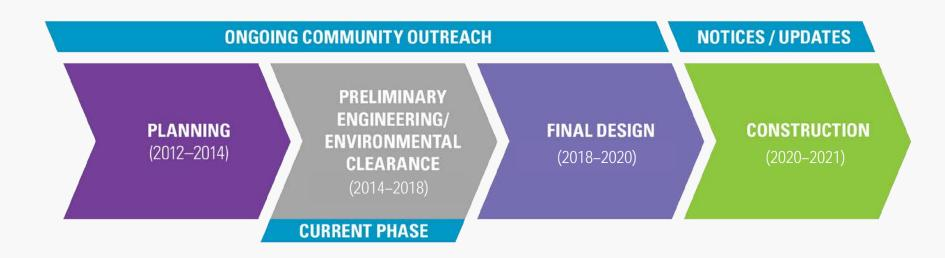
Alison Moss
University Bikeway
(619) 595-5354
alison.moss@sandag.org





NORTH PARK | MID-CITY BIKEWAYS

SCHEDULE: UNIVERSITY BIKEWAY









NORTH PARK | MID-CITY BIKEWAYS









BICYCLE MASTER PLAN – CITY OF SD







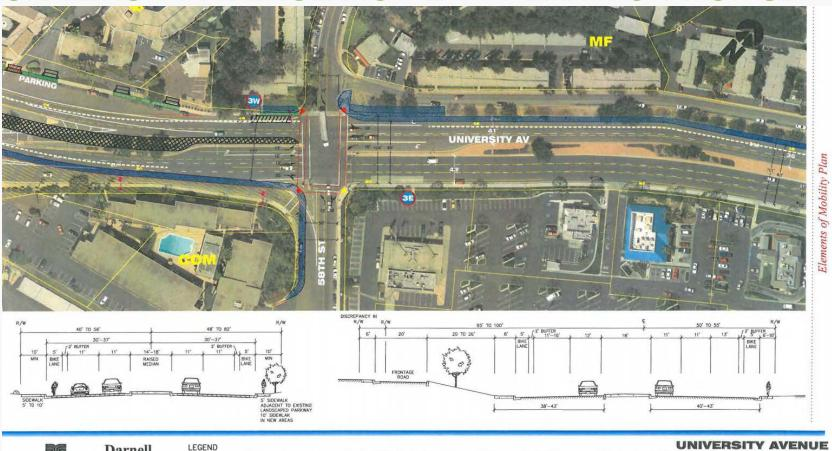




EXIST. ADA COMPLIANT

PROPOSED CURB RAMP

NIVERSITY AVENUE MOBILITY PLAN – CITY OF SD



REPLACE SIDEWALK - 10' WIDE

PROPOSED BUS PAD

REPLACE/ADD SIDEWALK - 5' WIDE XXXXXXXX PROPOSED RAISED MEDIAN





Darnell

& ASSOCIATES, INC.

TRANSPORTATION PLANNING

MOBILITY PLAN

OPTION 1



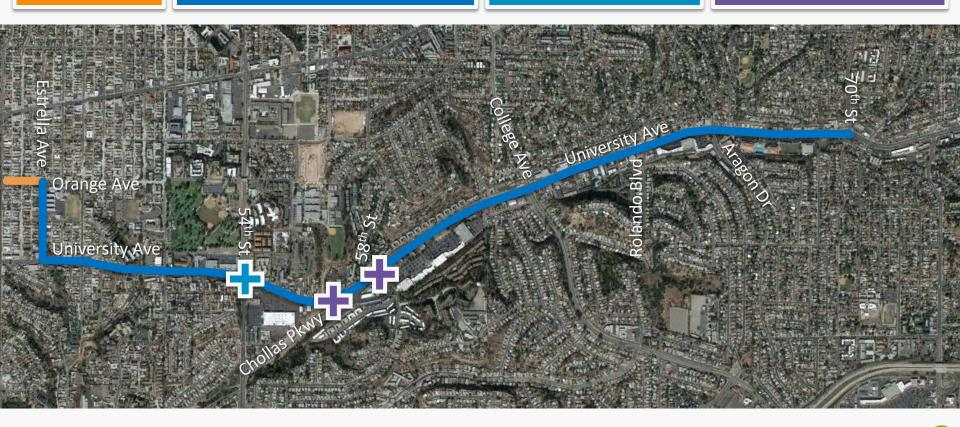
PROPOSED IMPROVEMENTS

Bike Boulevard

Buffered & Protected Bike Lanes

Protected Intersection

Reconfigure Intersection









PROPOSED IMPROVEMENTS:

Parking Protected Bike Lanes







PROPOSED IMPROVEMENTS:

Parking Protected Bike Lanes



PARK

Park away from the curb, outside the bikeway and to the left of the buffer zone.

LOAD

Use the buffer zone to access your car. Watch for passing bikes.

BIKE

Ride in the new protected bikeway. Watch for crossing pedestrians.

WALK

Use the pedestrian path to get to your destination or to the crosswalk.



PROPOSED IMPROVEMENTS


Protected Intersection





PROPOSED IMPROVEMENTS

Protected Intersection





UNIVERSITY BIKEWAY CITY HEIGHTS

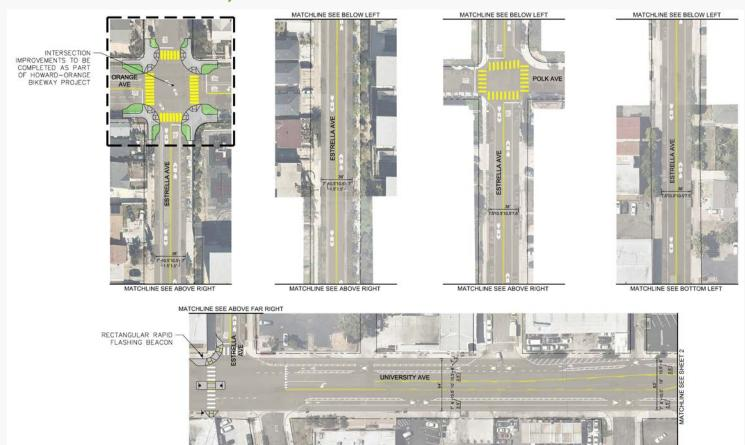
TERALTA EAST
FAIRMOUNT VILLAGE
COLINA PARK
CHOLLAS CREEK







ESTRELLA AVE, FROM ORANGE AVE TO UNIVERSITY AVE & UNIVERSITY AVE, FROM ESTRELLA AVE TO WINONA AVE

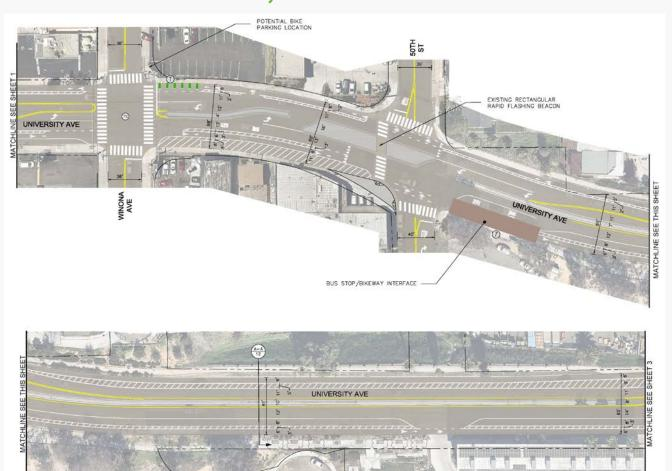








UNIVERSITY AVE, FROM WINONA AVE TO 52ND ST



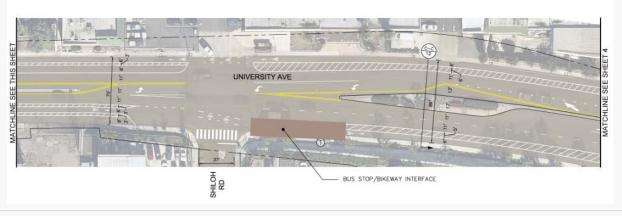






UNIVERSITY AVE, FROM 52ND ST TO SHILOH RD











UNIVERSITY BIKEWAY EASTERN COMMUNITIES

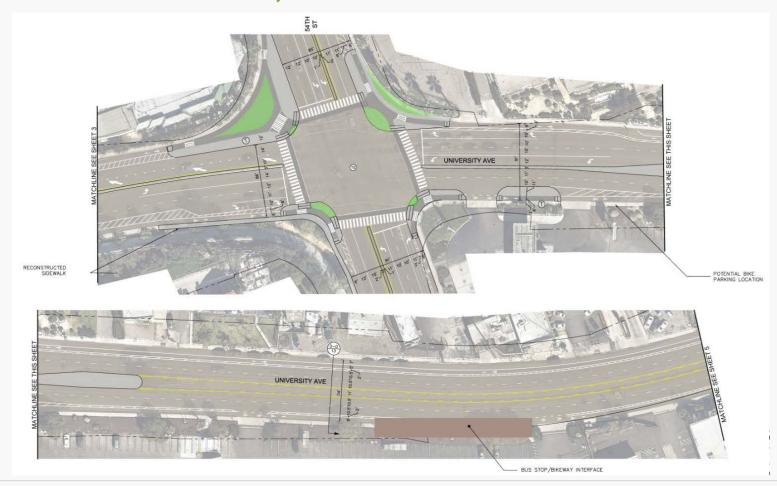
EL CERRITO HEIGHTS
ROLANDO
ROLANDO PARK
REDWOOD VILLAGE
OAK PARK
WEBSTER







UNIVERSITY AVE, FROM 54TH ST TO CHOLLAS PKWY

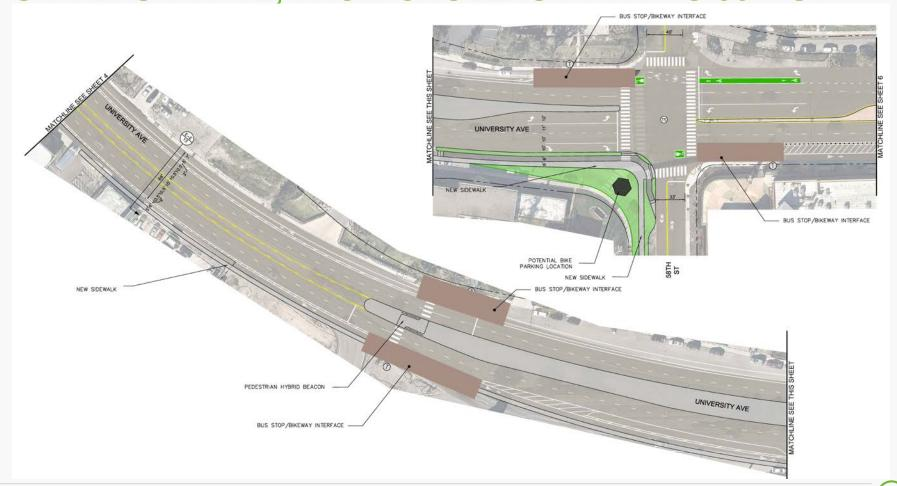








UNIVERSITY AVE, FROM CHOLLAS PKWY TO 58TH ST









UNIVERSITY AVE, FROM 58TH ST TO 60TH ST









UNIVERSITY AVE, FROM 60TH ST TO COLLEGE AVE

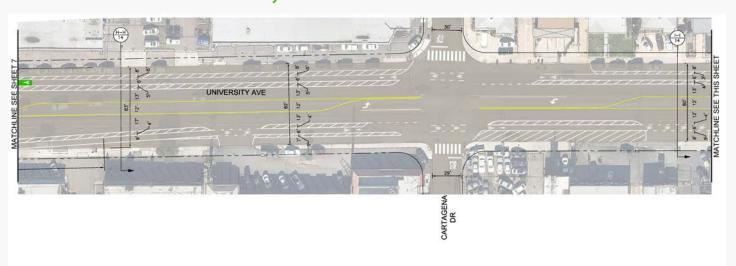









UNIVERSITY AVE, FROM COLLEGE AVE TO BONILLO DR



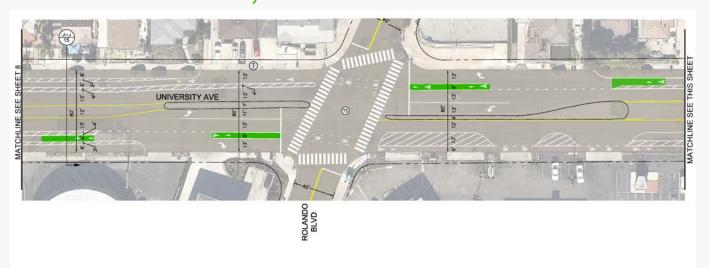


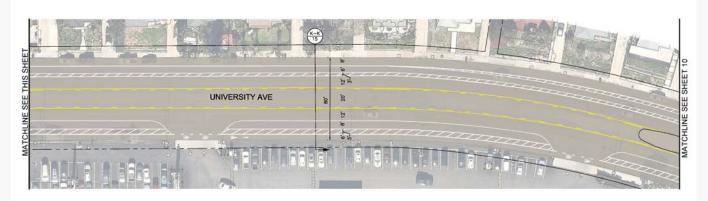






UNIVERSITY AVE, FROM ROLANDO BLVD TO ARAGON DR

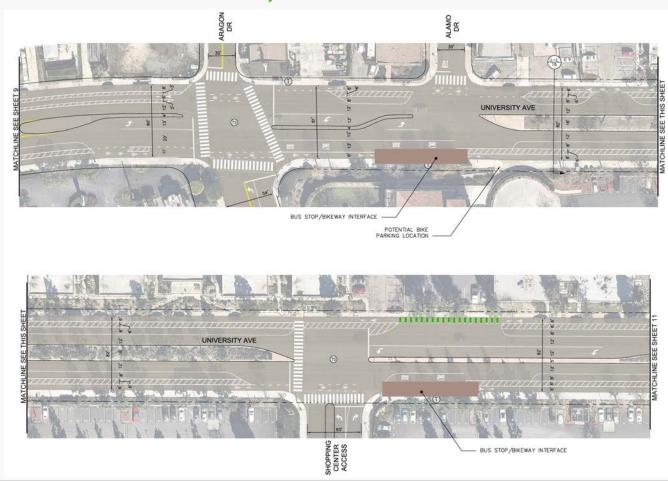








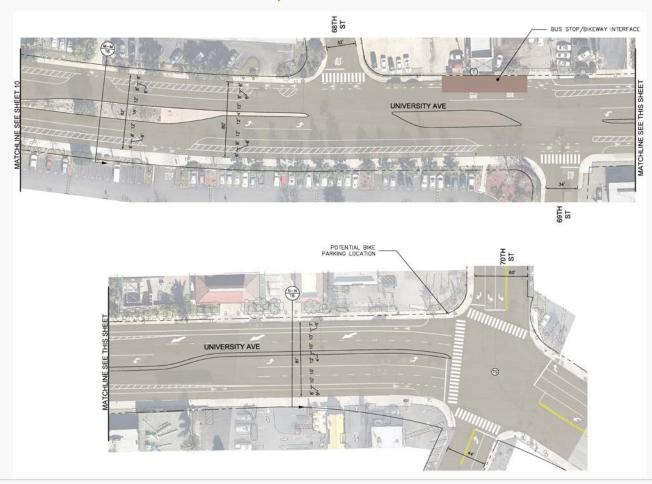
UNIVERSITY AVE, FROM ARAGON DR TO 68TH ST







UNIVERSITY AVE, FROM 68TH ST TO 70TH ST







FUTURE OPPORTUNITIES FOR INPUT

- I. Public Meeting (Late 2017 Early 2018)
- II. Revisit planning groups, including Eastern Area Communities Planning Committee (Spring 2018)
- III. Open House / Public Hearing (Late Spring 2018)



QUESTIONS?

Alison Moss
Project Manager
San Diego Association of Governments
(619) 595-5354 / Alison.Moss@sandag.org

KeepSanDiegoMoving.com/UniversityBikeway

