

# NORTH PARK | MID-CITY BIKEWAYS

**UNIVERSITY BIKEWAY** 

**SEPTEMBER 6, 2017** 







- I. Project Process / Timeline
- II. Project Overview
- III. Concept Plans

#### **SANDAG Project Manager**

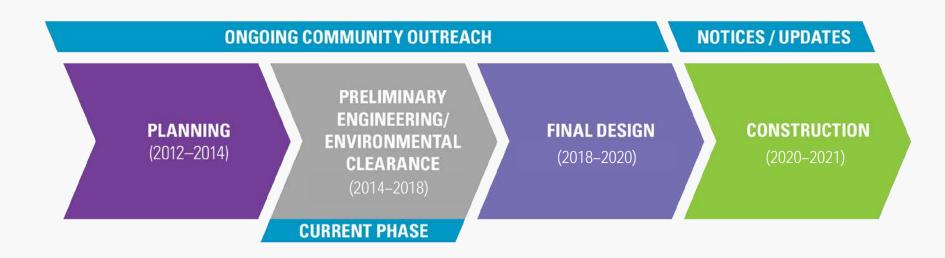
Alison Moss
University Bikeway
(619) 595-5354
alison.moss@sandag.org





# NORTH PARK | MID-CITY BIKEWAYS

#### **SCHEDULE: UNIVERSITY BIKEWAY**

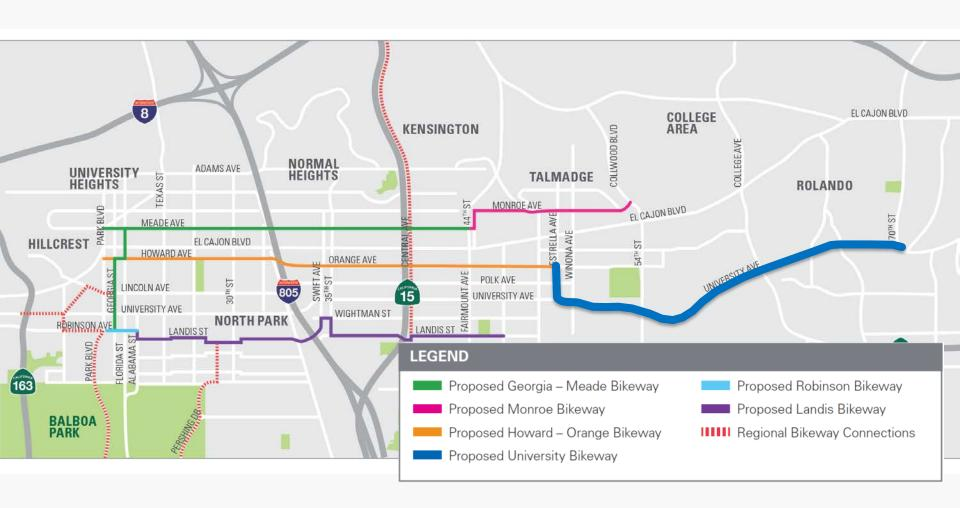








# NORTH PARK | MID-CITY BIKEWAYS









#### **BICYCLE MASTER PLAN – CITY OF SD**



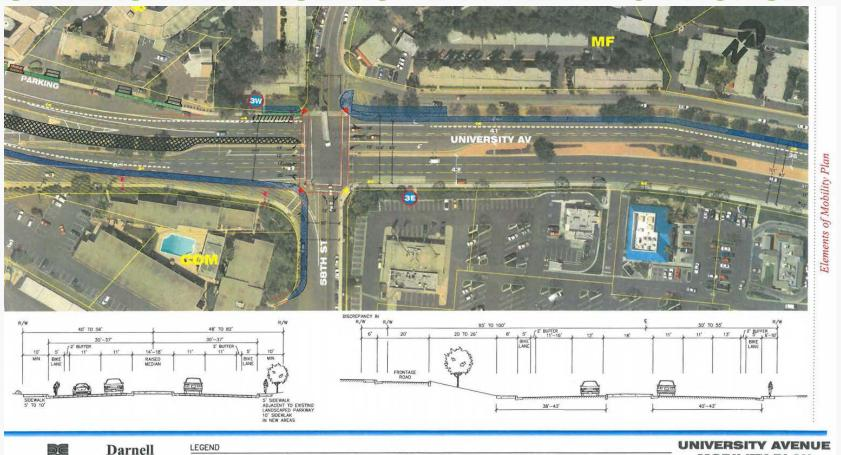




EXIST. ADA COMPLIANT

PROPOSED CURB RAMP

#### **UNIVERSITY AVENUE MOBILITY PLAN – CITY OF SD**



REPLACE SIDEWALK - 10' WIDE

PROPOSED BUS PAD

REPLACE/ADD SIDEWALK - 5' WIDE XXXXXXXX PROPOSED RAISED MEDIAN





& ASSOCIATES, INC.

TRANSPORTATION PLANNING

**MOBILITY PLAN** 

**OPTION 1** 



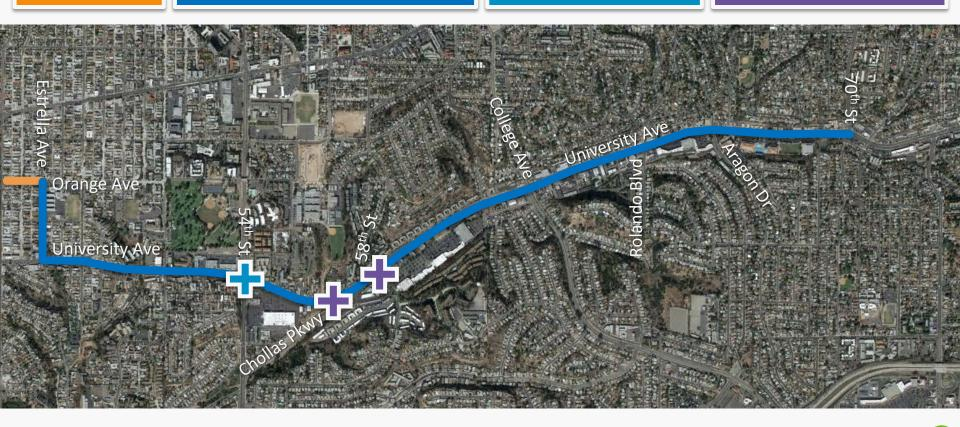
#### **PROPOSED IMPROVEMENTS**

Bike Boulevard

Buffered & Protected Bike Lanes

Protected Intersection

Reconfigure Intersection









#### PROPOSED IMPROVEMENTS:

Parking Protected Bike Lanes



#### **PARK**

Park away from the curb, outside the bikeway and to the left of the buffer zone.

#### LOAD

Use the buffer zone to access your car. Watch for passing bikes.

#### **BIKE**

Ride in the new protected bikeway. Watch for crossing pedestrians.

#### WALK

Use the pedestrian path to get to your destination or to the crosswalk.





#### **PROPOSED IMPROVEMENTS:**

Parking Protected Bike Lanes








#### **PROPOSED IMPROVEMENTS**

Protected Intersection





#### **PROPOSED IMPROVEMENTS**

Protected Intersection





# UNIVERSITY BIKEWAY CITY HEIGHTS

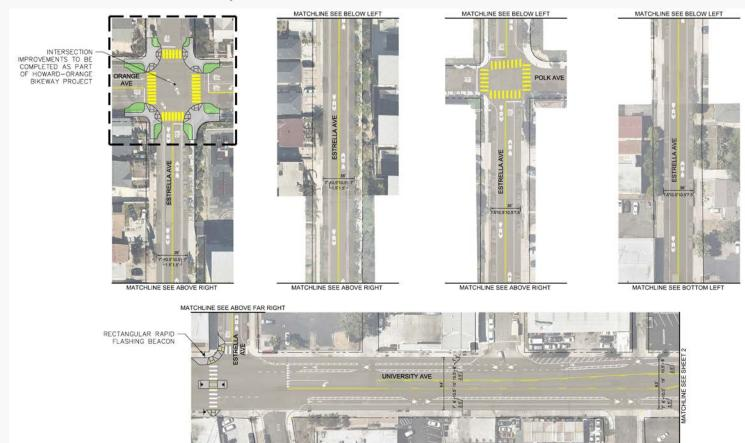
TERALTA EAST
FAIRMOUNT VILLAGE
COLINA PARK
CHOLLAS CREEK







# ESTRELLA AVE, FROM ORANGE AVE TO UNIVERSITY AVE & UNIVERSITY AVE, FROM ESTRELLA AVE TO WINONA AVE

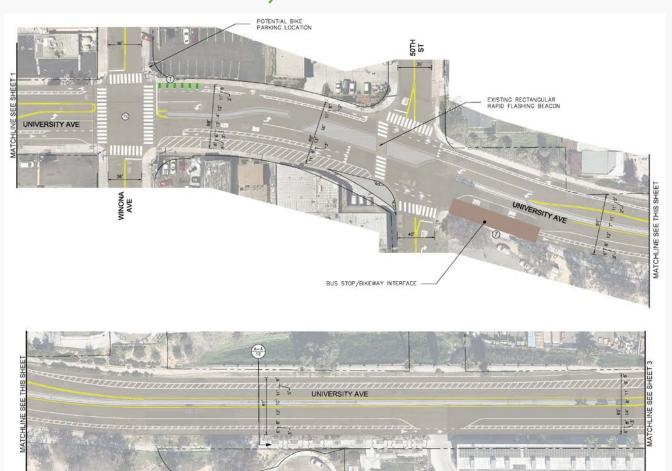








### UNIVERSITY AVE, FROM WINONA AVE TO 52ND ST



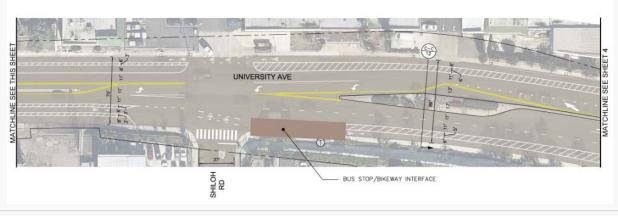






#### UNIVERSITY AVE, FROM 52ND ST TO SHILOH RD









# UNIVERSITY BIKEWAY EASTERN COMMUNITIES

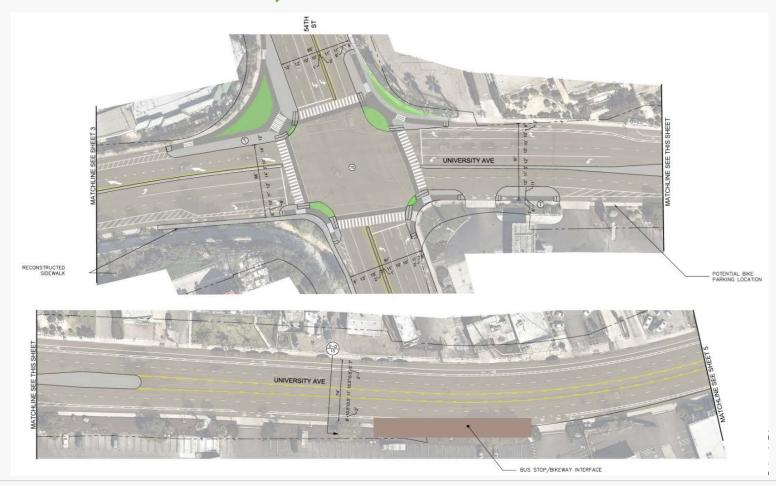
EL CERRITO
DARNALL
ROLANDO
ROLANDO PARK







#### UNIVERSITY AVE, FROM 54<sup>TH</sup> ST TO CHOLLAS PKWY

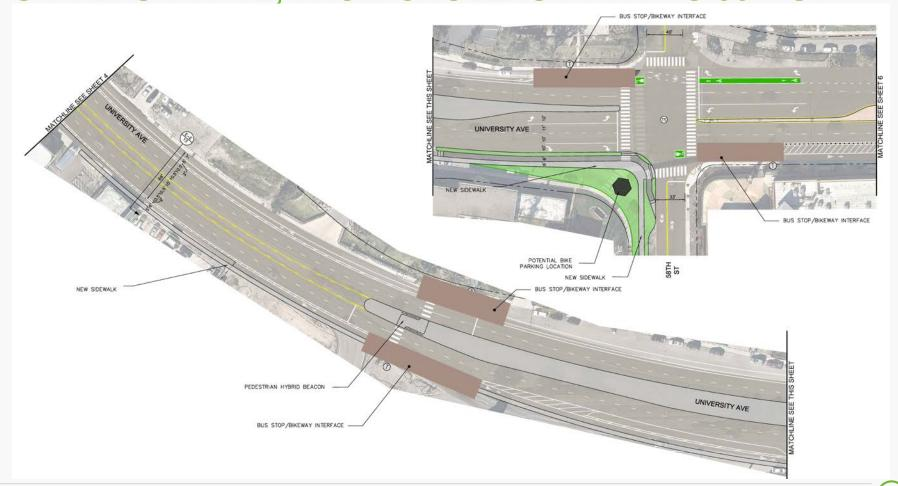








# UNIVERSITY AVE, FROM CHOLLAS PKWY TO 58<sup>TH</sup> ST









### UNIVERSITY AVE, FROM 58<sup>TH</sup> ST TO 60<sup>TH</sup> ST

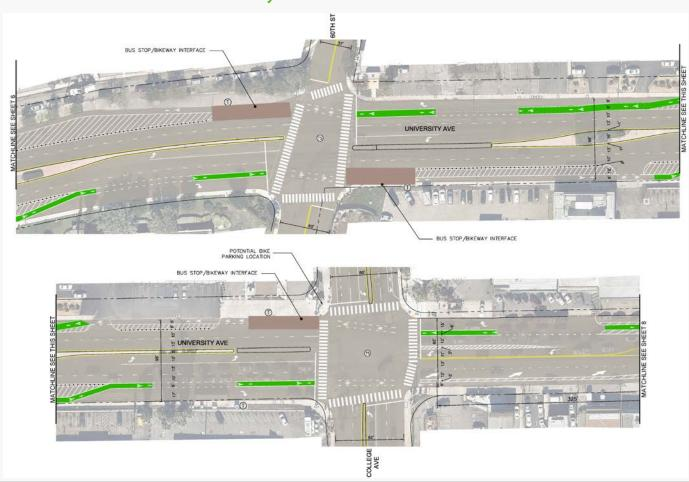








#### UNIVERSITY AVE, FROM 60<sup>TH</sup> ST TO COLLEGE AVE

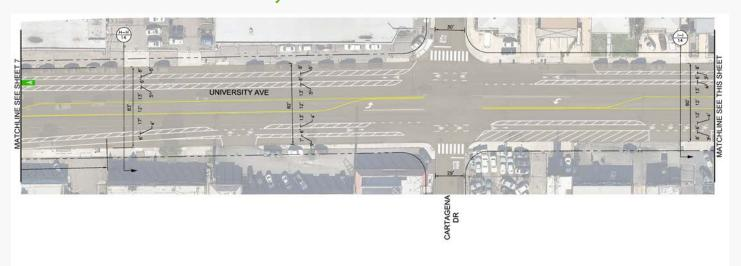









#### UNIVERSITY AVE, FROM COLLEGE AVE TO BONILLO DR

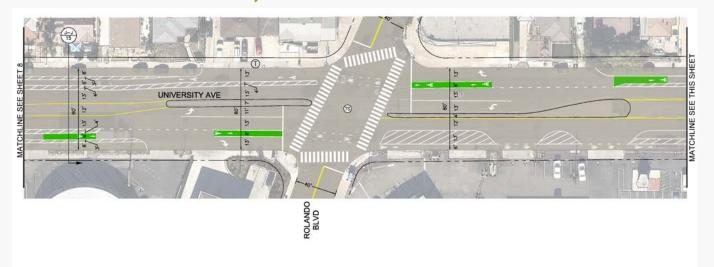


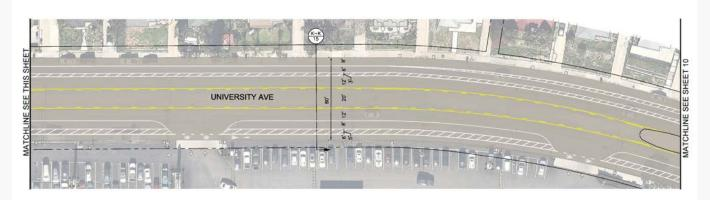






#### UNIVERSITY AVE, FROM ROLANDO BLVD TO ARAGON DR

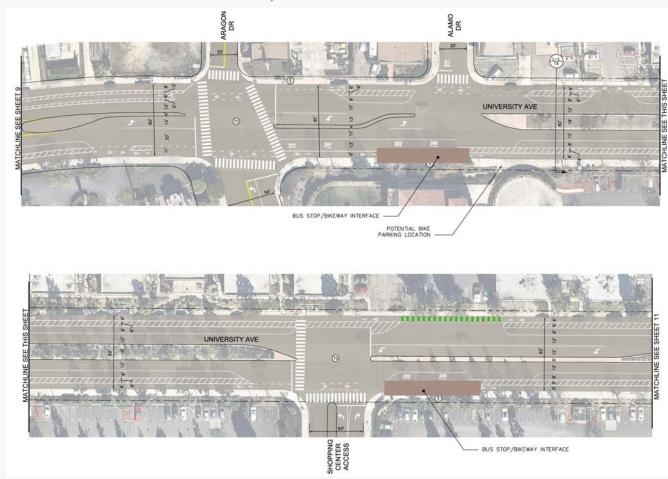








#### UNIVERSITY AVE, FROM ARAGON DR TO 68<sup>TH</sup> ST

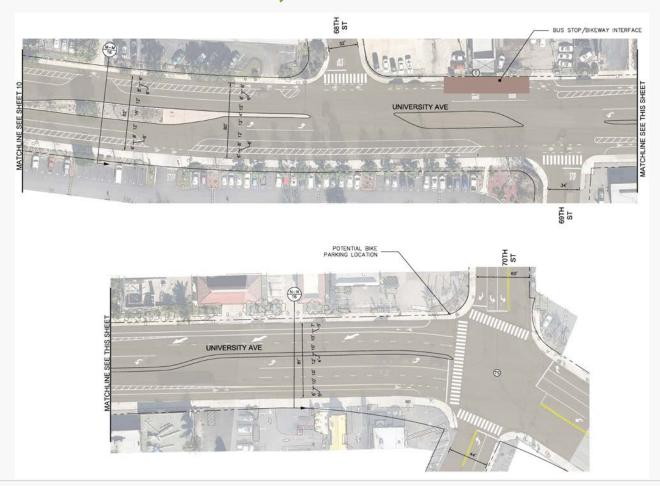








# UNIVERSITY AVE, FROM 68<sup>TH</sup> ST TO 70<sup>TH</sup> ST







# **QUESTIONS?**

Alison Moss Project Manager San Diego Association of Governments (619) 595-5354 / Alison.Moss@sandag.org

KeepSanDiegoMoving.com/UniversityBikeway

