

University Bikeway

Rolando Park Community Council

Chris Carterette AICP, Project Manager April 11, 2022

Agenda

University Bikeway

Update as of April 11, 2022





University Bikeway

University Avenue

- ~2.8 mi (Estrella Avenue to 69th Street)
- Protected/buffered bikeways, protected intersections, bus islands
- Approval of protected intersections largely based on community support
- \$8.6M ATP Grant + \$5.8M TIRCP Grant Thanks for your support!
- Anticipate construction in 2022

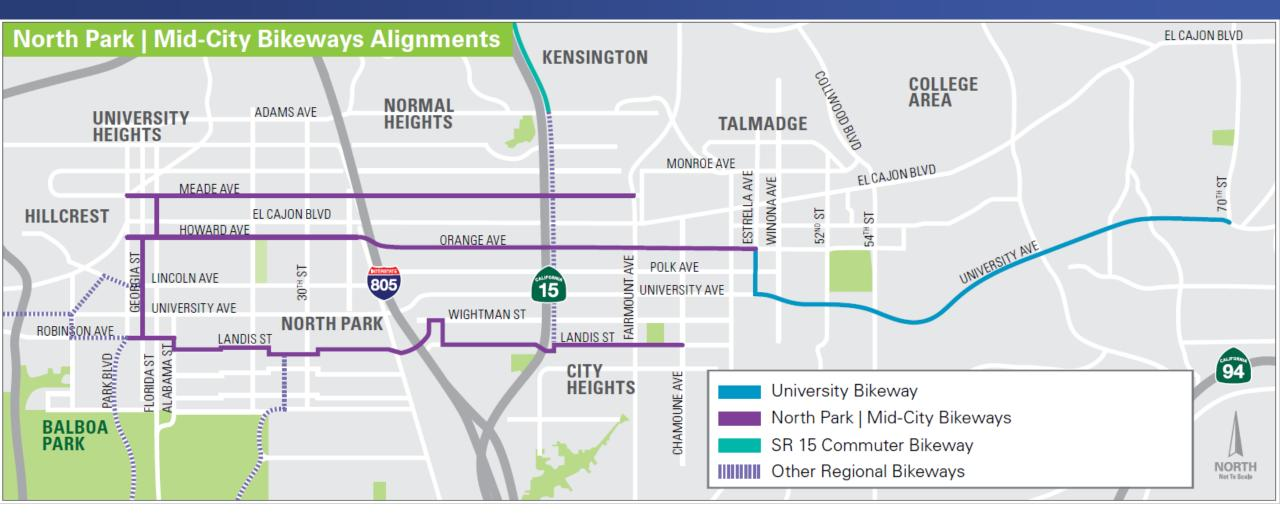


University Bikeway



University Bikeway

University Bikeway In Context



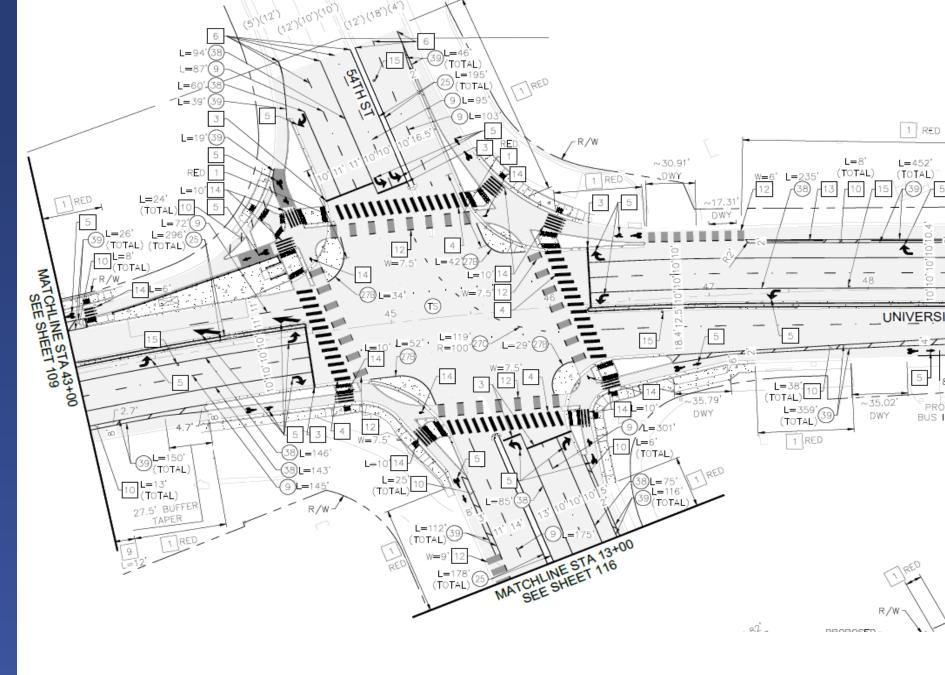
University Bikeway Locations of Improvements



University Ave at 54th Street

Enhanced Pedestrian Crossings

Protected
Intersection
Curb Extensions



Protected Intersection

Fremont, CA



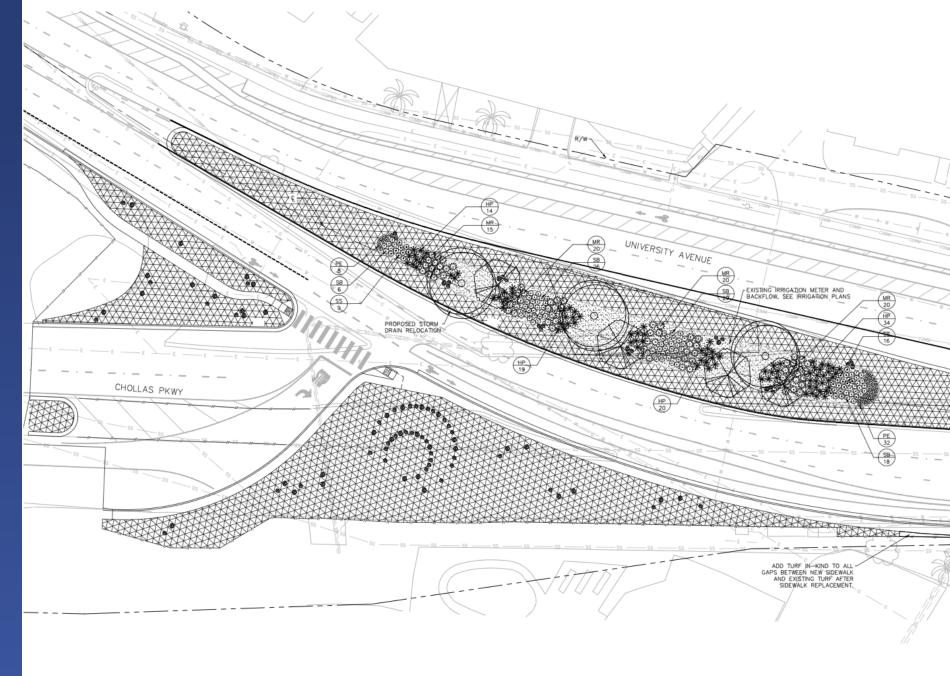
University Avenue at Chollas Pkwy

Close median on University

Reconfigure corners

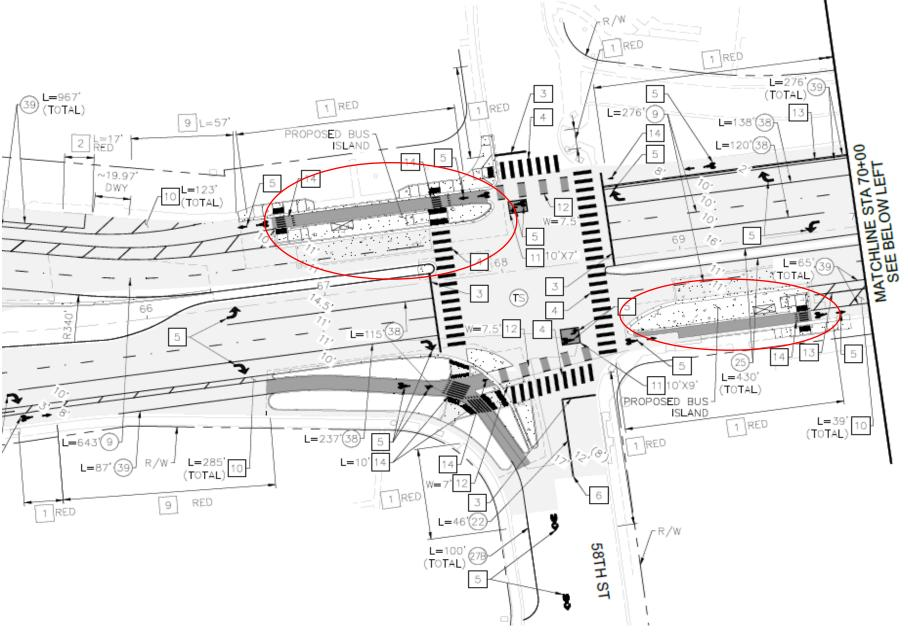
Calm traffic, shorten pedestrian crossing

Add landscaping



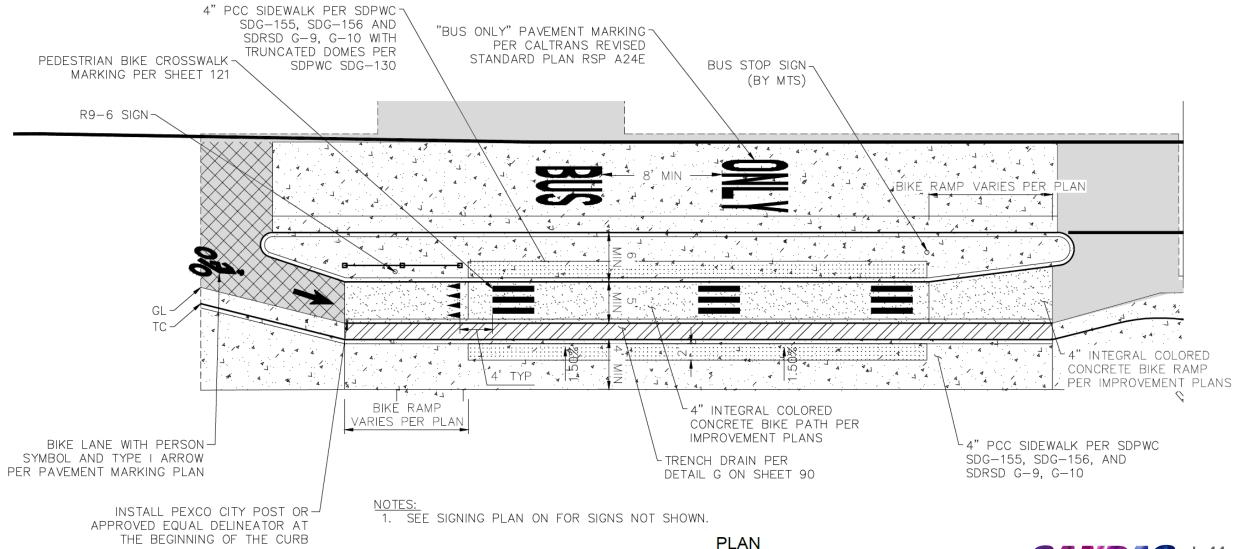
University at 58th Street

Proposed "Floating" Bus Islands

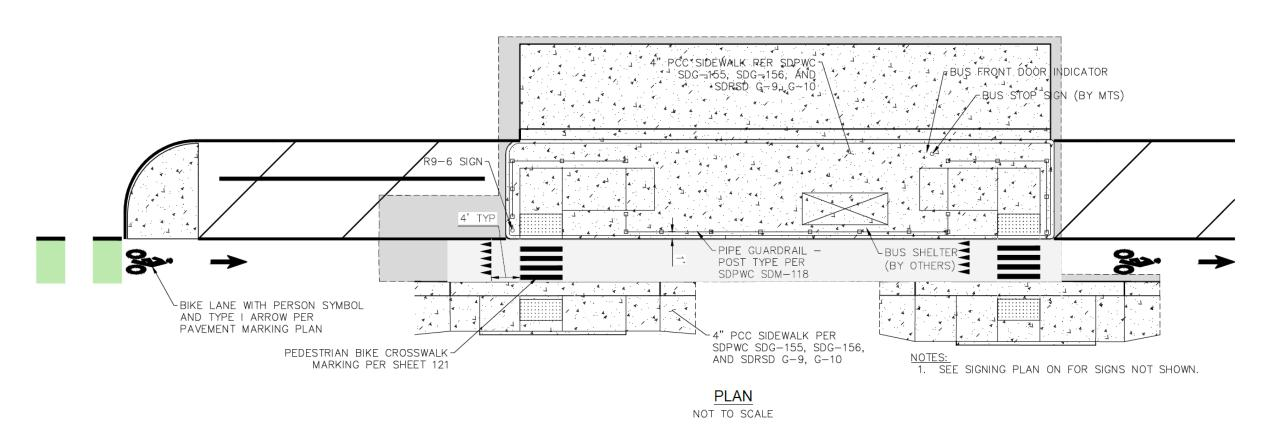


Floating Bus Island

Typical Design A



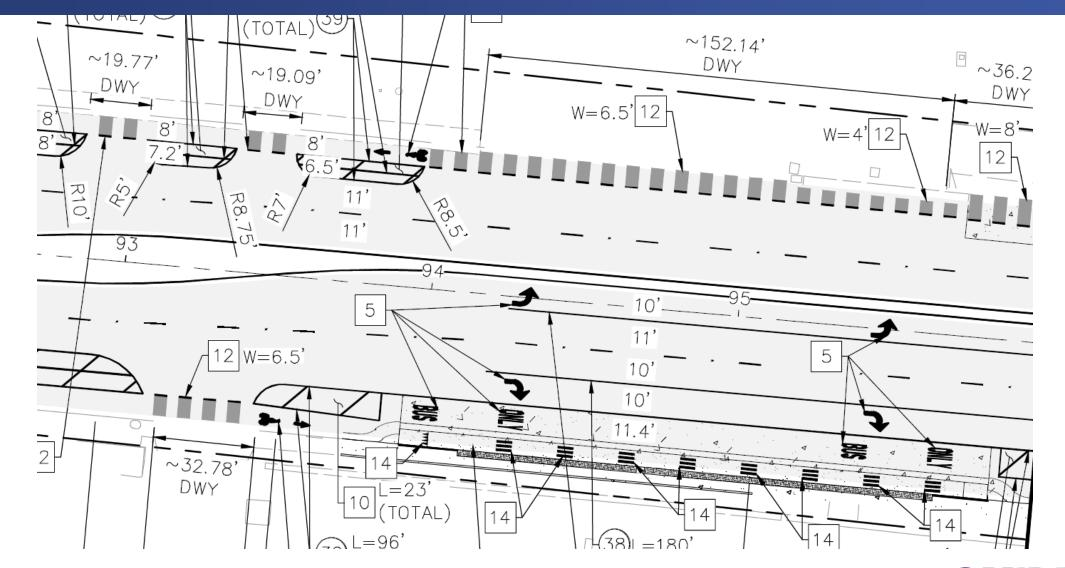
Floating Bus Island Typical Design B






Shared Bus Island

College Avenue





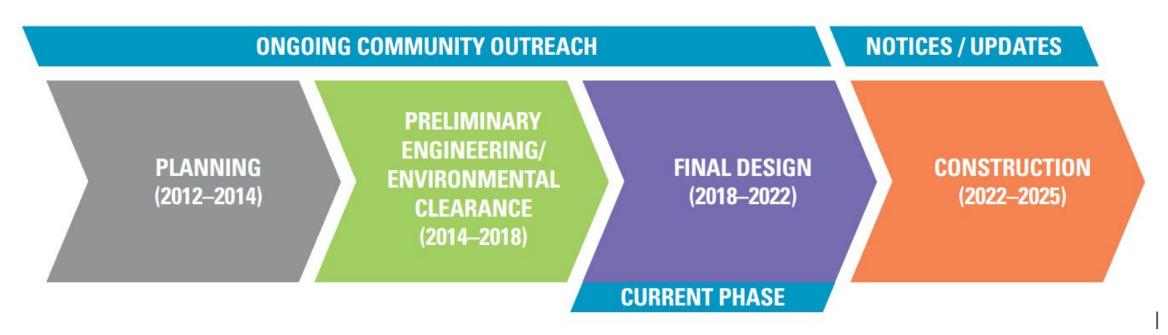
Project Status Next Steps

University Bikeway Anticipated Timeline

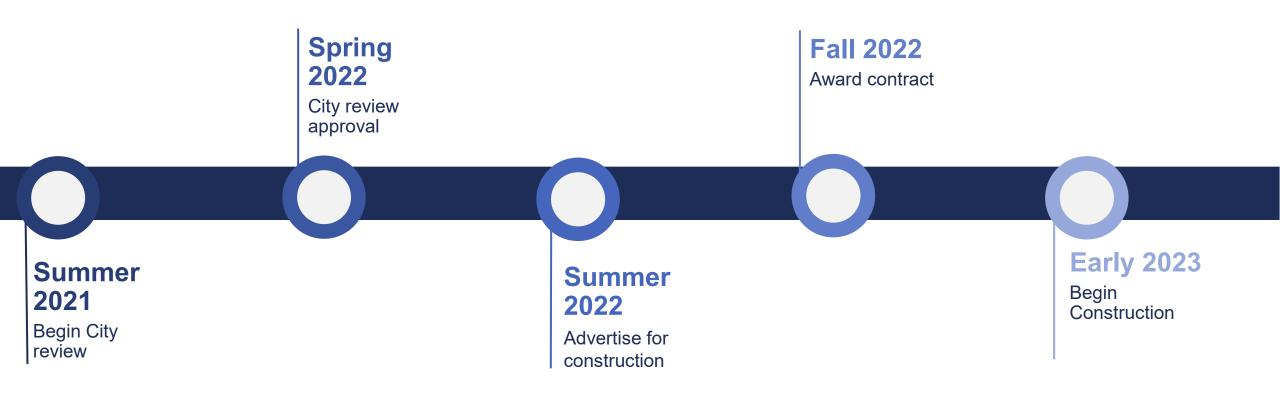
Submittal to City Review – Summer 2021

Construction – Early 2023

Open to Public – Spring 2025



Project Timeline



Stay connected with SANDAG

- Explore our website SANDAG.org
- Follow us on social media:

 @SANDAGregion @SANDAG
- Email: GObyBIKE@sandag.org

